


Kerepesi cemetery, Budapest





Where are your people buried?

- Your parents? (2?)
- Your Grand Parents (4?)
- Your Great Grand Parents (8?)
 - Name of graveyard
 - Have you been there?
 - Have you recorded it?





www.historicgraves.com

EXPLORE SEARCH ENGAGE DONATE ABOUT US

A community based heritage project which digitally records and publishes historic graveyard surveys and stories.

Local stories uniting to form a national resource with a global audience.

Donate to support the Historic Graves project

RECENT BLOG POSTS

Defining a mass grave

Do a google search for "mass grave Ireland" and Tuam comes up, top of the list. The phrase mass grave is used descriptively... Read more



RECENT GRAVEYARDS

St Mary's New Ross

Town/location: New Ross Province (County): Wexford (IE) View graveyard















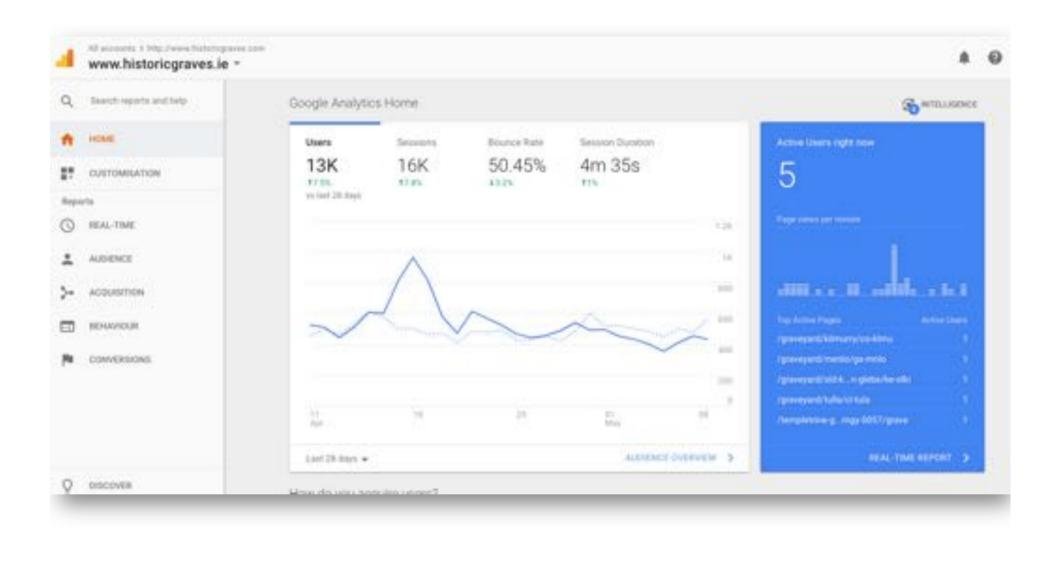








Map of surveyed graveyards 50 Map Satelite boverness. Aberdeen SCOTLAND Dundee Edinyurgh Glasgow United Kingdom NORTHERN Isle of Man Leeds Detilin Liverpool reland Cambridge WALES Oxford London Card III Brighton Southampton Plymouth Guernsey. Map data 02018 GeoBasia DE/SKD (0200% Google, Inst. Geogr. Nacional - Terrig of Use Caltie See



Drumahillen, drone photograph



Three Simple Steps to Survey an Historic Graveyard

STEP 1


1.Number
the
memorials
& take 1
photograph
per
numbered
memorial

STEP 2

1.Record each numbered memorial

STEP 3

1.Draw a relative location sketch plan of all numbered memorials on A4 sheet



records in a Graveyard Folder

2.Combine all


The Graveyard Folder




Every Historic Graveyard Survey builds a Graveyard Folder which contains

- 1. Grave Memorial Register
- 2.Sketch Plan
- 3.Thumbnail Contact Sheets (colour)
- 4. Numerically filed record sheets

Register



Sketch Plan



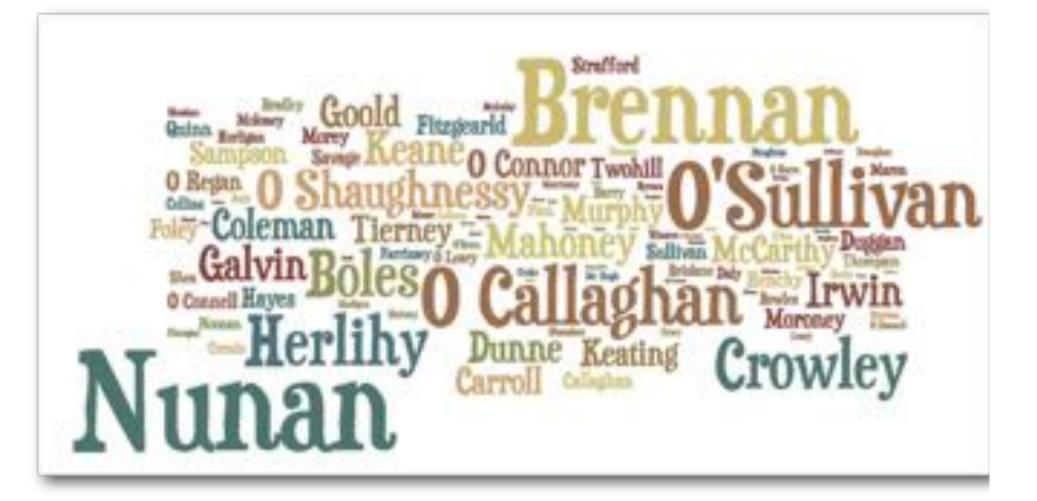
Contact Sheets



Record Sheets

descot lype		e of People Common a	-	ridelerisier
tow.	-	8-4	(rest.	1
No. of Street, or other Persons and Street, o				
and a second				
nergen.				
nove.				
nergine.		Jack .		





Map of surveyed graveyards 53 Map Satellite Greenland Finland. **Colori** Rossie Carrella Kazakhatan Mongolia United Status North Turkey China South Kares Atlantic Ocean Alpharoster Mexico Soudi Arabia Venazuele. /Ethiopia Paper New Garren **Indonesia** Tenjans **Angolis** Hamilies Indian Boltomaria Ocean nouth South Auktralia Pacific Atlantic Оснаи Orean South Africal Argentina

Southern

Map data @2016 Terms of Use

What does an archaeologist bring to a community?

- I. Survey Systems=Data
- 2. Describe
- 3. Interpret
 - I. Test hypotheses
 - 2. Tell Stories
- 4. Archive
 - I. Paper
 - 2. Digital
- 5. Always positive
- 6. Always listening (learning)

What does a community bring to a heritage project?

- I. Ownership
- 2. Work
- 3. Expertise in people & **families** in the place
- 4. Continuity
- **5. Content** –communities have content "coming out of their ears"
 - I. Metadata
 - 2. Geolocation
- **Reach** Posters/Videos = **content** = not ours but communities.
 - I. They share with us and it then becomes **our** story to tell. **Better** they also tell their story.



https://www.youtube.com/watch?v=IhHphbletBg

