

JNIVERSITY

**Resilient Cultural Heritage and Communities in Europe REACH Opening Conference** 

10-11, May, 2018, Budapest, Hungary

# **Developing Sustainability Decisions of an Abandoned Historic Rural Settlement: The Case of Basayas Village**

GÜLŞEN DİŞLİ<sup>1</sup>, MÜGE BAHÇECİ<sup>2</sup>

<sup>1</sup>NECMETTIN ERBAKAN UNIVERSITY, <sup>2</sup>BASKENT UNIVERSITY



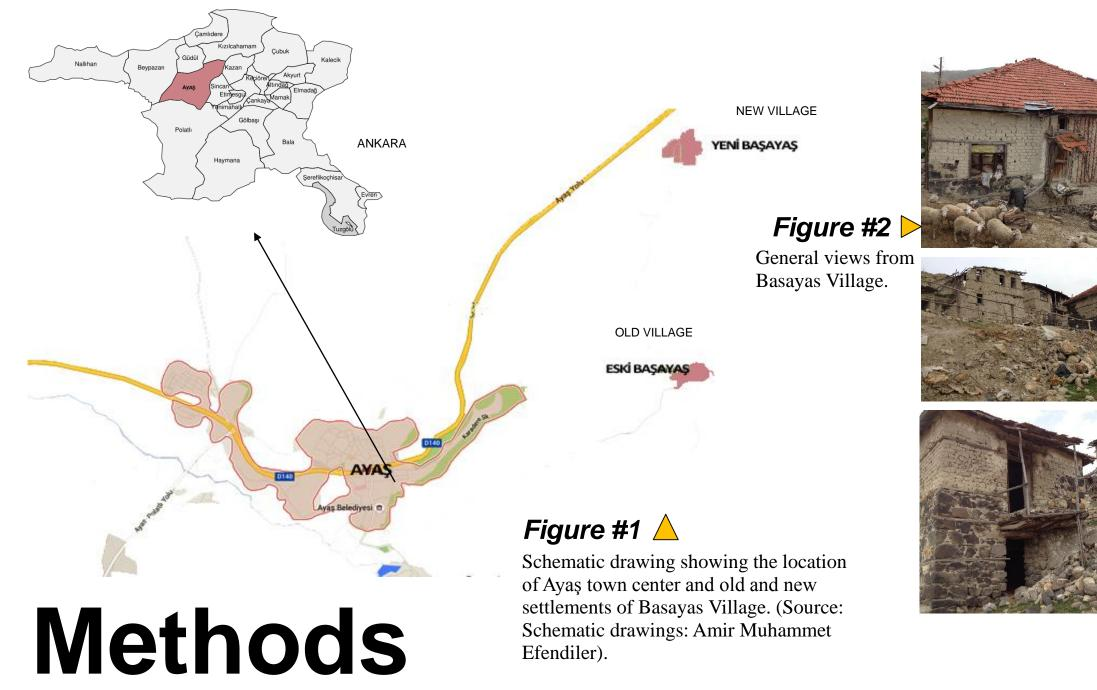
## Introduction

Başayaş Village, in Ayaş, Ankara, known as an old Turkmen settlement in the past, still preserves its natural and historic texture containing rural heritage areas, historic houses, mosque, and fountains. The village is located on the historic Silk Road, but today it is abandoned because of the establishment of a new village. Aim of this study is to reveal original values and to evaluate the current conditions and needs analysis of the old village in order to develop rural tourism in the area, and thus to enable revival of the historic village within the context of sustainability. Condition assessment of the village has been done by means of observations and oral history and then SWOT analysis have been carried out in order to evaluate the sustainability potentials of rural tourism and preservation of cultural heritage in the village. Sustainability decisions and recommendations presented with this study in order to develop rural tourism of the village were aimed to serve as a model for similar historic rural settlements.

Table #1 🧡	Rural tourism analysis of Basayas Village			
Rural tourism analysis of Basayas Village				
Rural areas	Ayaş mountains, Başayaş pond, Çakmacık, Varaka, Başkaraağaç, Kavakderesi and Çalı Pınarı plateaus, Ayaş stream, Çatak stream, Başayaş stream, pasture and grassland possibilities, Ayaş valley, cultivated fields and gardens-Terzin Kavağı, Buynuçça, Ağabağı, Kanlı Bahçe, Çukur Çayır, Obruk, Besimetdere [5].			
Rural heritage	Roman period old settlement called "Bahçe arası", historic houses, historic Başayaş Village mosque, historic Silk Road [5].			
Rural life	Agritourist: organic agriculture, dry land farming (wheat, barley and chickpea), beekeeping, hobby gardens Local activities: Turkmen traditions, traditional wedding ceremonies and entertainments, picnic organizations, ovine breeding nutrition/local cuisine: tarhana soup, Ayaş kapaması, Ayaş stew, Ayaş sarması, baklava, höşmerim, local bread Fruit growing- mulberry, cherry, sweat cherry, apple, pear Thermal tourism- hot spring Tableland tourism			

#### **LOCATION**

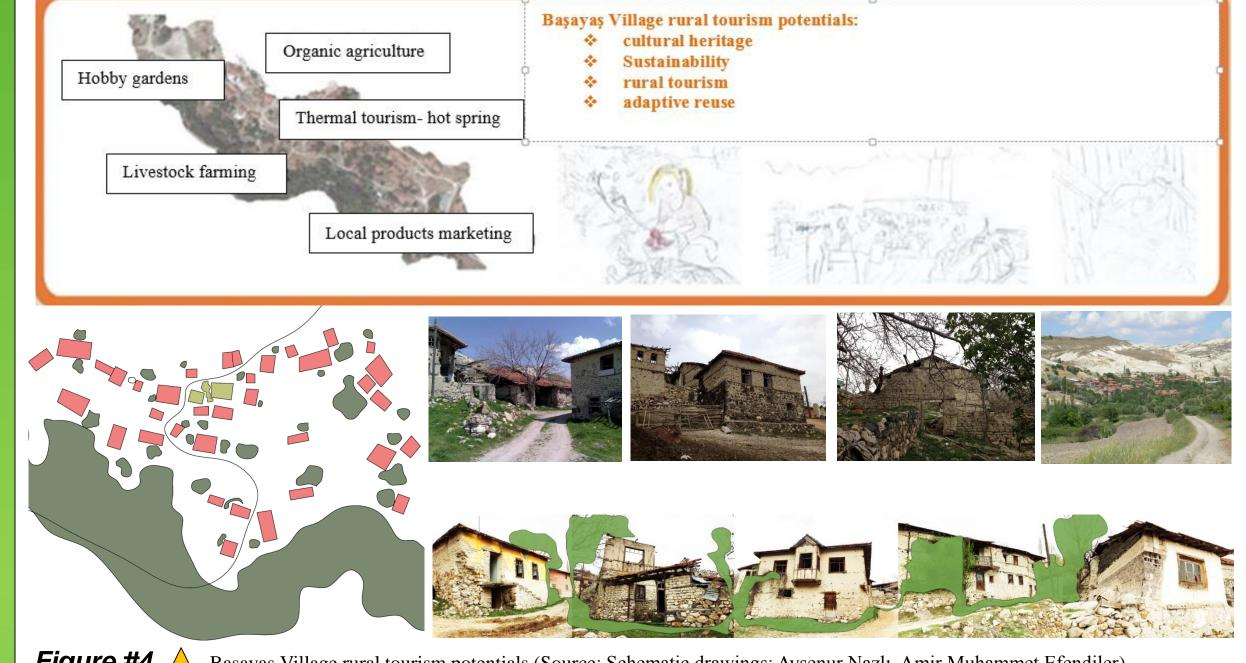
Başayaş Village, located on the historic Silk Road, is an important settlement some five kilometers distant from Ayaş town center connected to the city of Ankara (Figure 1). Ayaş is an historic settlement which was ruled by Hittites, the Phrygians, Gallates, Romans, Seljuks, and Ottomans at different times of history [1] (Figure 2).



This study was carried out as part of an architectural education. Field works have been conducted together with third and fourth year architecture students. Condition assessment and needs analysis, analysis of rural tourism potentials of Basayas Village, and SWOT analysis regarding to sustainability of its rural tourism potentials and conservation of its cultural heritage have been the basic methods used during research. Literature survey, archival, and historic research as well as field works and oral history were the other methods applied.

### Results

		Crafts- socks and gloves weaved with Ayaş wool
Rural		Nature walk, cycling, atv tour
Rural	tourism	Local community, overnight tourists
society		



**Figure #4** A Basayas Village rural tourism potentials (Source: Schematic drawings: Aysenur Nazlı, Amir Muhammet Efendiler).

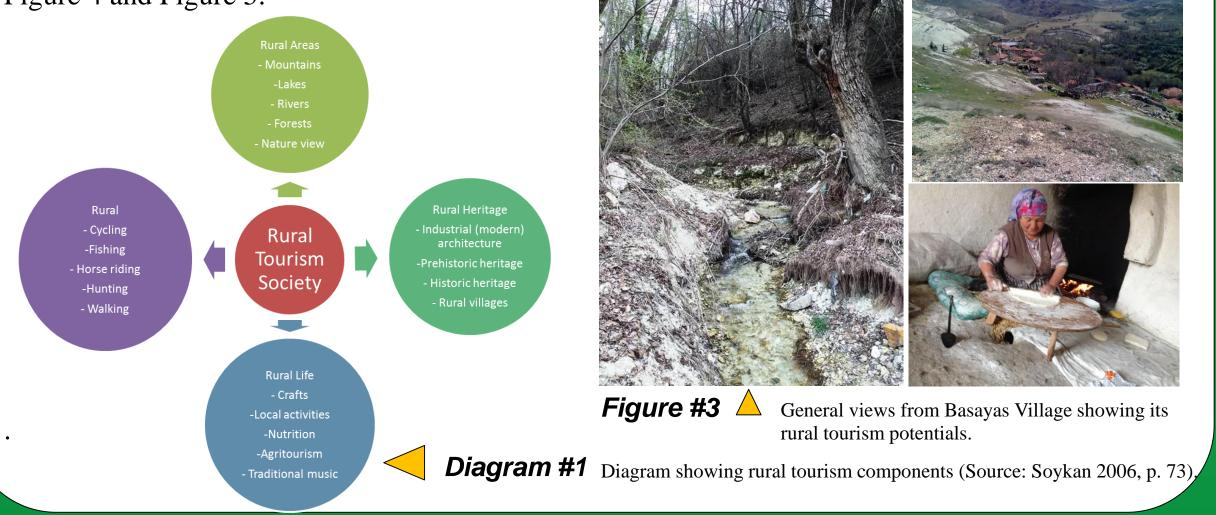
	Başayaş Village						
Strenghts	Weaknesses	Opportunities	Threads				
- Revival of service	-Need for efficient	-Protection of culture and	- Possibility of increase in				
industry by means of	promotional and ownership	cultural heritage of the village by	environmental pollution,				
possible rural tourism	activities	means of restoration activities	auto park and traffic				
activities	-Need for correct	<ul> <li>Awareness raising in</li> </ul>	problems as a result of				
-Protection of	programming activities for	environmental and traditional	possible population growth				
destroyed,	the sustainability of	values	because of increase in rural				
dysfunctional	ecological tourism, cultural	-Creating employment	tourism activities				
historic buildings by	tourism, and pasture tourism	opportunities for the local	-Inadequate financial				
means of their	- Need for correct	society, especially for the	resource in order to realize				
rehabilitation and	identification of production	women and youths	possible rural tourism				
refunctioning	and marketting trends and	-Development of infrastructure	activities				
suitable for the needs	correct planning of need	and upperstructure opportunities	<ul> <li>Risk for unqualified</li> </ul>				
of inhabitants	analysis of the village	in order to be able to realize the	restoration activies of				
- Enabling of this	- Need for experienced	recommended rural tourism	historic buildings because				
refunctioning for the	educators in order to teach	activities	of fast development				
development of	the activities designed for the	-Possibilty of increase in cultural	ambition and risk for				
promotion of the village	rural odevelopment of the	interaction	decreasing environmental				
-Rich rural and natural	village to the local society	-Having suitable climatic	qulity because of possible				
areas of the village and	and entreprenaur	conditions for agricultural	over capacity usage				
its rich cultural heritage	-Need for quality provision	production	-Risk for effective				
opportunities	and effective production and	-Having an irrigation pond	organizing among local				
- Rich traditional crafts	marketting for agricultural,	completed in 2013	administration, civl society				
and local products	local, and traditional	-Being located on historic Silk	organizations, public, and				
	products	Road and thus suitability for	local inhabitants.				
		cultural routes programmes.					

#### **Condition Assessment**

Basayas Village, established by nomad Turkmans, have rich endemic vegetation with forests suitable for ovine breeding. Agriculture and animal husbandry are the primary economic potentials of the village. Tomato, melon, water melon, carrot, pepper, bean, sweet cherry, mulberry, apple, pear, and grape are basic agricultural products of the area. Cultivation of grapevines is highly developed in the village [2]. In the village there is no health clinic, school, and public training center. Because of the establishment of a new village in 1990s, this historic village encountered the problem of abandonment, and as a result, the old mosque of the village dated 15th century and old houses lost their function, mostly destroyed and today life continues just in ten dwellings. Infrastructure problems of the village could be solved only in 2011.

#### **Rural Tourism Potentials and Analysis of Basayas Village**

In order to reveal the authenticity and original values to develop the rural tourism in the village and to explore the area, field works, literature survey and student projects have been applied. Components of rural tourism have been determined as; environmental beauty, agricultural tourism, traditional festive, small town atmosphere, nature view, open air activities, and national parks [3]. All those components have been classified in four groups as; rural areas, rural life, rural heritage, and rural [4] (Diagram 1) (Figure 3). According to those criteria, rural tourism potentials of the village have been summarized in Table 1, and shown in schematic drawings an photographs in Figure 4 and Figure 5.





## Conclusions

Primary outputs of the research were;

- Registering the historic mosque in the village and thus providing its legal protection,
- Conducting condition assessment of the village and documenting some of the historic building with traditional techniques
- Increasing conservation awareness for the architectural students
- Determining cultural and natural values of the village
- Developing possible suggestions for the sustainable rural tourism potentials of historic village.

#### ACKNOWLEDGEMENT

Authors would like to thank to the elected head of the village and 2015-2016 Spring Semester MIM 444 Course students for all their valuable contributions, especially during the field works. Note: This poster is developed as part of a forthcoming journal paper in Online Journal of Art and Design, 6(3), 2018.

### Bibliography

- 1. Ayaş'ın Görsel Tarihi. (1999). Ankara: Ayaş Belediyesi Yayınları.
- 2. Karaman, A. F. (2006). XIX. Yüzyıl Ortalarında Ankara Vilayeti'ne Bağlı Ayaş Kazası'nın Sosyal ve İktisadi Durumu. Unpublished Master's Thesis. Gazi University.
- 3. Doğan, G. (2012). Ankara İli Ayaş İlçesinin Kırsal Turizm Potansiyeli Açısından Değerlendirilmesi. Unpublished Master's Thesis. Ankara University.
- 4. Soykan, F. (2006). Avrupa'da kırsal turizme bakış açısı ve kazanılan deneyim. II. Balıkesir Ulusal Turizm Kongresi, 20-22 Nisan 2006, Balıkesir, Balıkesir Turizm İşletmeciliği ve Otelcilik Yüksekokulu, 71-87.

